SECTION 3: PROPOSALS FOR THE 11 HOUSING MARKET CHARACTERISTIC AREAS

9. OUTER SOUTH EAST

3.9. The Outer South East area is characterised by a distinctive pattern of settlements and countryside areas. This includes the major settlement of Garforth, together with the smaller settlements of Kippax, Swillington, Allerton Bywater, and Micklefield. There are also a few much smaller hamlets such as Ledston and Ledsham. Garforth is the main Town Centre in the area with a large range of shops and services, and Kippax also has a large local centre. There are a number of primary schools in each of the settlements, and secondary schools in Garforth and Allerton Bywater. The area is bounded by the administrative boundary of the neighbouring Selby District Council to the east. Kev main line rail services are available via the Leeds/York line with two stations in Garforth and one in Micklefield, and the A63 and A642 also serve the area. Parts of the M1 just fall inside the north and western boundaries, linking to the A1(M) to the north. The River Aire runs along the southern boundary, creating a key feature of the area in the Lower Aire Valley which forms part of the wider network of Green Infrastructure across the District, and links to Fairburn Ings and St Aidan's to the south east and the City Centre and the Kirkstall Valley to the north west. With the river and the various lakes and ponds this provides a valuable ecological resource and leisure attraction.

Overall, the socio-economic profile shows that of working households in Outer South East Leeds 30% earn less than £20000 p.a. whilst 6% earn £50,000 or more. In terms of unemployment, there was an unemployment rate of 1% in 2014 (claimants of working population). A number of Neighbourhood Plans are also being prepared within this area.

RETAIL PROPOSALS FOR OUTER SOUTH EAST

- 3.9.1 The main retail centres within Outer South East are the Town Centre of Garforth and the higher order Local Centre of Kippax.
- 3.9.2 For each centre a review of the centre boundary and survey of current uses has been undertaken. The Council is not allocating sites for retail in these centres but has made boundary changes which may provide scope to accommodate additional retailing. The survey of uses has been used to determine the Primary Shopping Area and frontages (primary and secondary).
- 3.9.3 For policies and guidance referring to centre boundaries, Primary Shopping Areas and proposals within protected shopping frontages, please refer to Section 2 of this document. These policies must also be read in conjunction with the Retail and Town Centres section of the Core Strategy. In addition to the designated centres outlined above, the site requirements for the housing site at Stourton Grange (HG2-124) set out that a new centre should be delivered as part of this development.

HOUSING PROPOSALS FOR OUTER SOUTH EAST:

- 3.9.4 See Section 2, paragraphs 2.26 2.71 for the Housing overview which explains the context for the housing allocations in this area.
- 3.9.5 **Total housing target for Outer South East** (set out in the Core Strategy) = 4,600 units (7% of District wide total).

Total number of dwellings/capacity to be allocated:

3.9.6 The target of 4,600 residential units does not mean that land for 4,600 new units is newly allocated for housing. From the overall total, existing allocations (previous UDP housing allocations not developed), planning permissions expired since 31.3.12 and planning permissions with units still remaining to be built between 31.3.12 (the base date of the Plan) and 1.4.16 as well as recently expired permissions have been deducted. These sites are listed in Policy HG1 below and count towards the overall target. They are shown as identified housing sites on the Plan.

POLICY HG1 – IDENTIFIED HOUSING SITES

THE SITE ALLOCATIONS PLAN IDENTIFIES SITES WHICH:

1) HAVE EXISTING OR RECENTLY EXPIRED PLANNING PERMISSION FOR HOUSING OR MIXED USE INCLUDING HOUSING, OR

2) WERE PREVIOUSLY ALLOCATED FOR HOUSING IN THE UNITARY DEVELOPMENT PLAN,

AS IDENTIFIED HOUSING SITES.

3) ALL IDENTIFIED HOUSING SITES ARE IN PHASE 1 FOR RELEASE, IN ACCORDANCE WITH CORE STRATEGY POLICY H1.

4) IDENTIFIED HOUSING SITES CONTRIBUTE TO THE TARGETS FOR THE ELEVEN HOUSING MARKET CHARACTERISTIC AREAS SET OUT IN CORE STRATEGY POLICY SP7.

IN OUTER SOUTH EAST THE SITES SHOWN AS IDENTIFIED HOUSING SITES ARE:

Plan Ref	Saved UDP Ref	Address	Capacity	Completed post-2012	Under construction	Not started
HG1-304	H3-3A.29	Barrowby Lane, Garforth	33	33	0	0
HG1-305	H3-3A.31	Micklefield (south of)	150	0	0	150
HG1-306	H3-3A.32	Manor Farm buildings, Micklefield	14	0	0	14
HG1-307	H3-3A.32	Church Lane and Manor Farm (existing phase 3 housing allocations), Micklefield	400	10	0	390
HG1-308	n/a	Barleyhill Road, Garforth	30	17	13	0
HG1-309	n/a	Beech Grove Avenue Garforth	9	0	0	9
HG1-310	n/a	Grange Court, Garforth	58	0	0	58
HG1-311	n/a	Bullerthorpe Lane (Temple Point), Colton	69	69	0	0

Plan Ref	Saved UDP Ref	Address	Capacity	Completed post-2012	Under construction	Not started
HG1-312	H3-3A.27	Selby Road, Garforth	68	68	0	0
HG1-313	n/a	Land Off Birch Grove, Kippax, Leeds	6	6	0	0
HG1-314	n/a	Church Lane Swillington	14	6	0	8
HG1-315	n/a	51 W estfield Lane Kippax	6	0	0	6
HG1-316	n/a	Royal Oak, Cross Hills, Kippax	11	67	5 4	0
HG1-317	n/a	2 Brigshaw Lane, Allerton Bywater	8	0	0	8
HG1-318	n/a	Queens Court, Queen St Allerton Bywater	9	0	0	9
HG1-319	n/a	Queen Street - Hollinshurst Depot, Allerton Bywater	76	0	29	47
HG1-320	H3-3A.20	Queen Street, (land south of Leeds Road), Allerton Bywater	114	114	0	0
HG1-321	n/a	Land Adjacent To West Court, Park Lane, Allerton Bywater, Castleford, WF10 2AJ	5	0	0	5
HG1-472	n/a	Ledston Hall, Hall Lane, Ledston, Leeds, WF10 2BB	10	0	0	10
MX1-27	n/a	Station Road, Allerton Bywater	262	109	18	135
		Identified housing total:	1,352	439	64	849

3.9.7 Completions post 2012 plus sites under construction or not started can be deducted from the target (the sum of the last 3 columns in the table) to leave a residual for allocation for housing.

So, the residual target is 4,600 –1352 = 3,248 units

POLICY HG2 – HOUSING ALLOCATIONS

- 1) THE SITE ALLOCATIONS PLAN ALLOCATES SITES FOR HOUSING AND MIXED USE INCLUDING HOUSING, IN ACCORDANCE WITH CORE STRATEGY POLICY SP7.
- 2) HOUSING ALLOCATIONS ARE PHASED FOR RELEASE IN ACCORDANCE WITH CORE STRATEGY POLICY H1.
- 3) ANY SPECIFIC SITE REQUIREMENTS ARE DETAILED UNDER THE ALLOCATION CONCERNED

IN OUTER SOUTH EAST THE SITES ALLOCATED FOR HOUSING ARE:

Phase 1							
Plan Ref	Address	Area ha	Capacity	Green/Brown			
HG2-124	Stourton Grange Farm South, Selby Road - Ridge Road, Garforth	147.3	2,314	Greenfield			
HG2-129	Ash Tree Primary School, Kippax	0.5	22	Brownfield			
HG2-130	Land at 25 - 29 High Street, Kippax	0.4	16	Brownfield			
HG2-135	Barnsdale Road, Allerton Bywater	1.8	49	Brownfield			
HG2-235	Stocks Blocks site, Ninelands Lane, Garforth	8	240	Brownfield			
Phase 1 total: 2,641							

Phase 3	hase 3						
Plan Ref	Address	Area ha	Capacity	Green/Brown			
HG2-125	Pit Lane (land to south of), Micklefield LS25	4.3	79	Greenfield			
HG2-126	Micklefield Railway Station Car Park (land to north of), Micklefield, LS25 0.7		18	Greenfield			
HG2-127	Newtown Farm, Micklefield	1.6	42	Greenfield			
HG2-128	Selby Road/Leeds Road, Kippax	1.5	40	Greenfield			
HG2-131	Whitehouse Lane, Great Preston	1.2	40	Greenfield			
HG2-132	Brigshaw Lane (land to east of), Kippax 3		76	Greenfield			
HG2-133	Ninevah Lane, Allerton Bywater	2.9	65	Mix 50:50			
HG2-134	Carlton View, Allerton Bywater	0.9	25	Greenfield			
	385						
	Housing allocat	3,026					

3.9.8 Sites allocated for housing in Outer South East have a total capacity of 3026 which is under the target by 222. Section 2, paragraph 2.29 explains the overall approach to achieving the targets for each HMCA. Paragraphs 2.36 – 2.39 explain the phasing of sites.

Site Specific Requirements For Sites Allocated For Housing In Outer South East

3.9.9 The Site Allocations Plan housing allocations mean that should a planning application for housing on an allocated site be submitted to the Council, it is acceptable in principle by virtue of it being allocated for that use in the Local Plan. However, each planning application is judged on its individual merits and where there are specific requirements that will need to be applied, these are listed against each site below. Some planning requirements apply equally to all sites and so are not detailed for each site specifically. See Section 2, paragraphs 2.43 – 2.54 for generic site requirements.

Site Reference: HG2-124 (1232B)

Site Address: Stourton Grange Farm South, Selby Road - Ridge Road, Garforth

Housing allocation

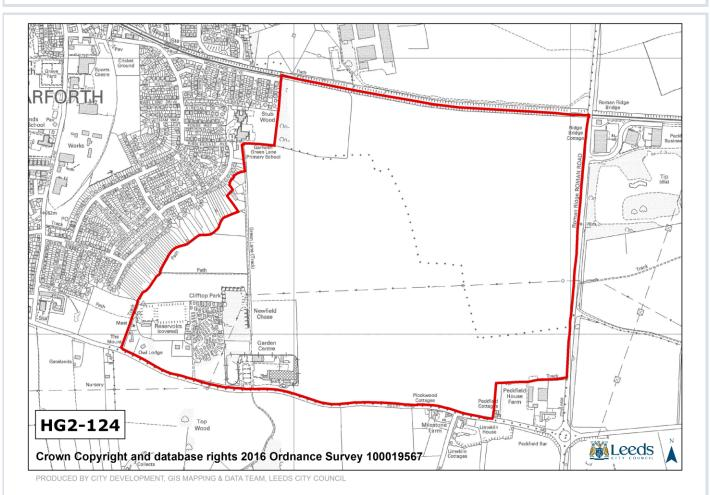
Site Capacity: 2314 units

Site Area: 147.31 hectares

Ward: Garforth and Swillington

HMCA: Outer South East





A comprehensive development brief for the development of a new sustainable community needs to be provided, including consideration of the laying out of a new community park and substantial landscaping/planting along the western boundary of the site. The masterplan should also consider a landscape buffer to the east to help retain physical separation of Garforth and Micklefield. Provision for schools, a local centre, new community park and pedestrian and cycle access to East Garforth train station, and supporting infrastructure and services are necessary, but not exhaustive, site requirements. In recognition of drainage capacity issues in the Garforth area, the development will have to demonstrate that there will be no negative cumulative impact on the wider drainage system in the Garforth area. A 15 metre strip of land following the line of the water mains should be protected from development.

In accordance with Core Strategy Policy P7, creation of a new local centre to support the residential growth on this site is required. A range of supporting retail and commercial uses/services will be supported in line with Policy P2.

• Highway Access to Site:

Public Transport Access: Pedestrian access to East Garforth Station should be provided

• Local Highway Network:

This site will have a significant impact on the A63 through Garforth and M1 junctions 46 and 47. Possible mitigation is likely to include a southern bypass of Garforth and capacity enhancements at M1 Junctions 46 and 47 as agreed with Highways England. A comprehensive masterplanning and transport planning exercise will be needed to confirm the details of the road network and public transport enhancements needed to mitigate this major site.

• Public Transport Access:

Pedestrian access to East Garforth Station should be provided

• Ecology:

An Ecological Assessment of the site is required and liaison with Natural England. Provide Biodiversity Buffer to westen boundary and also to woodland blocks within the site (not to be used for private garden space). Mitigation measures will need to be provided in relation to the SSSI to minimise recreational impacts. Substantial on-site greenspace (formal and informal) should be provided to minimise the desire to travel on foot to similar sites nearby. Off-site contribution to be provided for positive management of Roach Lime Hills SSSI, to be agreed with Natural England.

• Culverts and Canalised Water Courses:

The site contains a culvert or canalised watercourse. Development proposals should consider re-opening or restoration in accordance with saved UDP Policy N39B

• Greenspace:

Provision of a new community park will be required on site.

• Education Provision:

1 x 2 form entry primary school, and 1 x through school with 2 form entry primary and 4 form entry secondary.

• Gas Pipelines:

The site is affected by a gas pipeline. Detailed design layout should have regard to the building proximity distance required. Consult with Northern Gas Networks to see if any additional plant protection provisions are needed.

Site Reference: HG2-125 (1176)

Site Address: Pit Lane (land to south of), Micklefield

Housing allocation

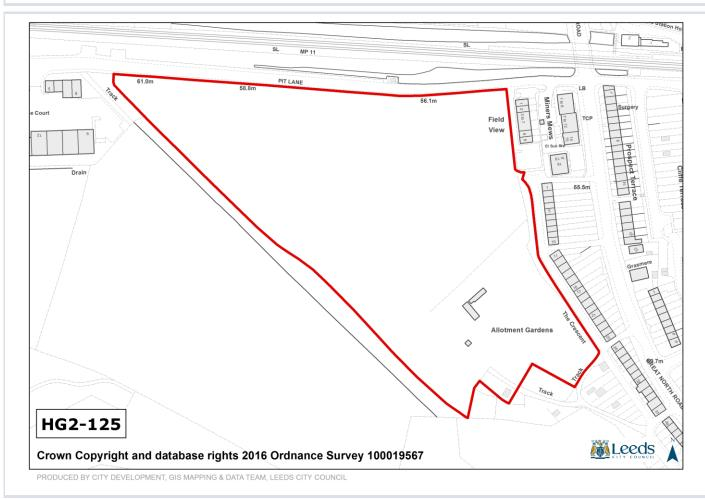
Site Capacity: 79 units

Site Area: 4.3 hectares

Ward: Kippax and Methley

HMCA: Outer South East





• Local Highway Network:

This site, along with others in Micklefield, will have a cumulative impact on Jcn 47 of the M1. To mitigate this impact the development will be required to contribute towards any improvement scheme as agreed with Highways England.

• Greenspace:

The south-eastern part of the site is currently being used for allotments. Retention or replacement of allotments will need to be considered at detailed design stage.

Site Reference: HG2-126 (1174)

Site Address: Micklefield Railway Station Car Park (land to north of), Micklefield, LS25

Housing allocation

Site Capacity: 18 units

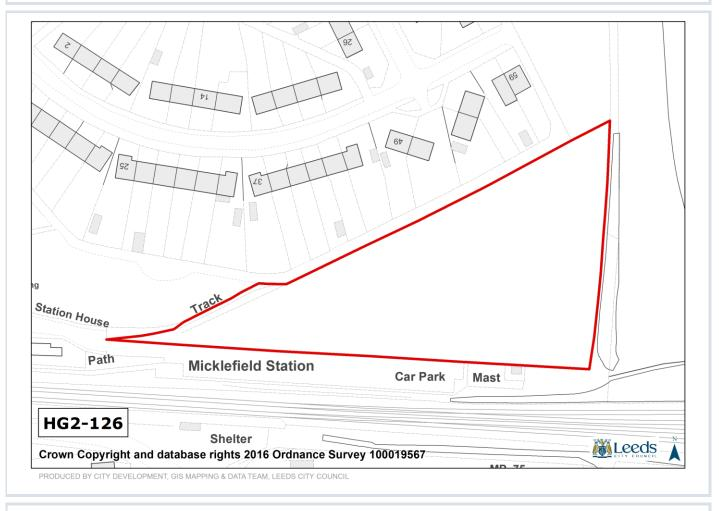
Site Area: 0.66 hectares

Ward: Kippax and Methley

HMCA: Outer South East

Phase: 3





No site specific requirements

Site Reference: HG2-127 (4200B)

Site Address: Newtown Farm, Micklefield

Housing allocation

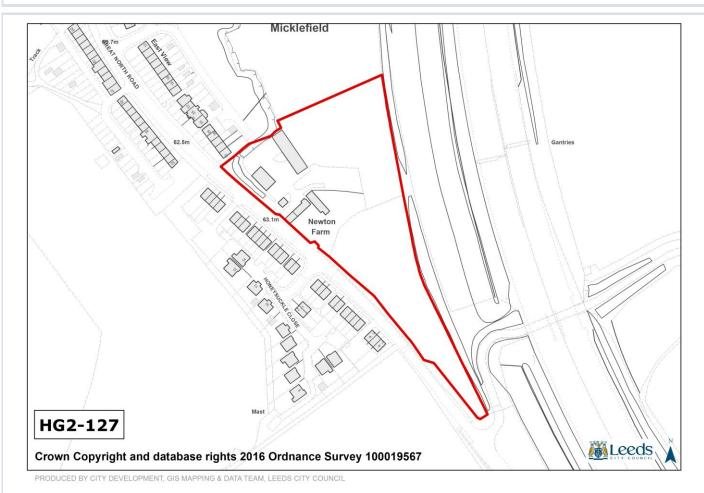
Site Capacity: 42 units

Site Area: 1.57 hectares

Ward: Kippax and Methley

HMCA: Outer South East





• Ecology:

Provide a biodiversity buffer (not private garden space) from the boundary of Micklefield Quarry SSSI at the north-west part of the site. This buffer should not form part of public open space, and access to the public prevented with appropriate fencing – to be agreed with Natural England. The buffer zone should be enhanced to create Magnesian Limestone grassland and put into positive management.

Site Reference: HG2-128 (3109C)

Site Address: Selby Road/Leeds Road, Kippax

Housing allocation

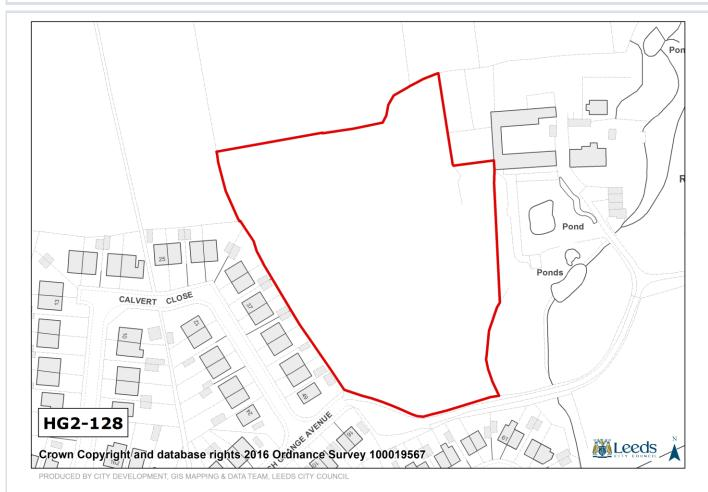
Site Capacity: 40 units

Site Area: 1.47 hectares

Ward: Kippax and Methley

HMCA: Outer South East





• Ecology:

An Ecological Assessment of the site is required and liaison with Natural England. Mitigation measures will need to be provided in relation to the SSSI to minimise recreational impacts. Appropriate on-site greenspace (formal and informal) should be provided to minimise the desire to travel on foot to similar sites nearby, and an off-site contribution to be agreed and provided for positive management of Roach Lime Hills SSSI, to be agreed with Natural England.

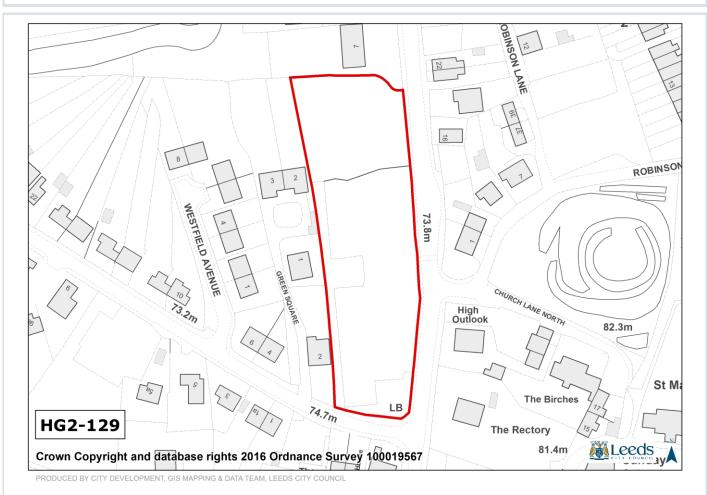
Site Reference: HG2-129 (265)

Site Address: Ash Tree Primary School, Kippax

Housing allocation

- Site Capacity: 22 units
- Site Area: 0.55 hectares
- Ward: Kippax and Methley
- HMCA: Outer South East





• Older persons housing/independent living:

The site is suitable for older persons housing/independent living in accordance with Policy HG4

• Conservation Area:

The boundary treatment relates to the former school and is considered to be a non-designated heritage asset. Any development should preserve or enhance the significance of such assets, including the contribution made by their setting. Strong justification would be required for demolition rather than reuse of the boundary.

• Scheduled Ancient Monuments (I & II):

The site is in the setting of a Scheduled Monument. Any development should preserve the significance of the Monument and its setting.

Site Reference: HG2-130 (5013)

Site Address: Land at 25 - 29 high Street, Kippax

Housing allocation

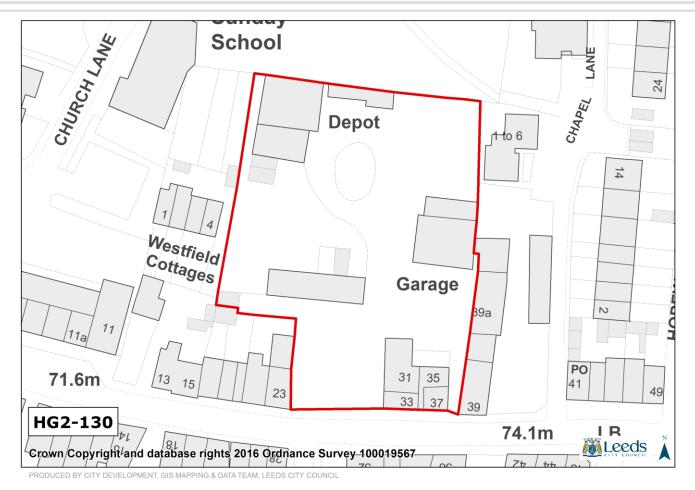
Site Capacity: 16 units

Site Area: 0.4 hectares

Ward: Kippax and Methley

HMCA: Outer South East





• Older persons housing/independent living:

The site is suitable for older persons housing/independent living in accordance with Policy HG4

• Listed Buildings:

The site includes, and is in the setting of, Listed Buildings. Any development should preserve the special architectural or historic interest of Listed Buildings and their setting. The Listed Building within the site is considered to be a Building At Risk. Any new development here should include the conservation and restoration of the property.

Site Reference: HG2-131 (3100B)

Site Address: Whitehouse Lane, Great Preston

Housing allocation

Site Capacity: 40 units

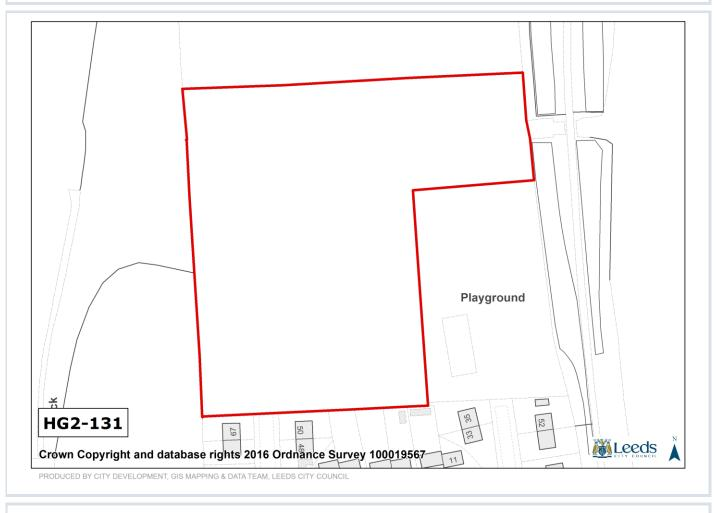
Site Area: 1.16 hectares

Ward: Garforth and Swillington

HMCA: Outer South East

Phase: 3





No site specific requirements

Site Reference: HG2-132 (1175A)

Site Address: Brigshaw Lane (land to east of), Kippax

Housing allocation

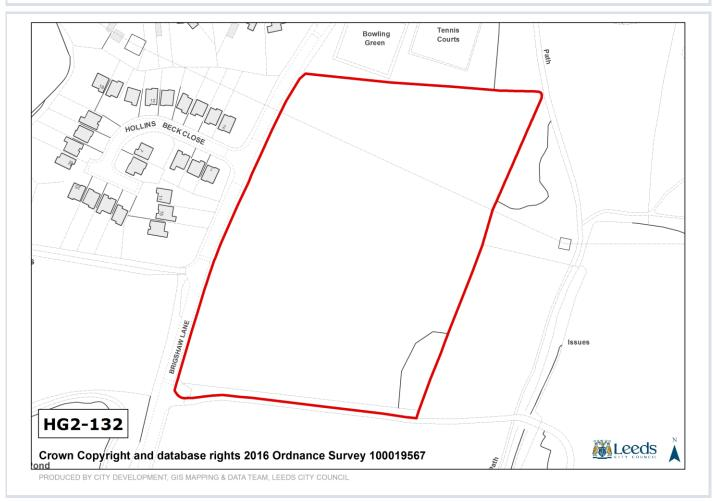
Site Capacity: 76 units

Site Area: 3.03 hectares

Ward: Kippax and Methley

HMCA: Outer South East





• Older persons housing/independent living:

The site is suitable for older persons housing/independent living in accordance with Policy HG4

Site Reference: HG2-133 (1357)

Site Address: Ninevah Lane, Allerton Bywater

Housing allocation

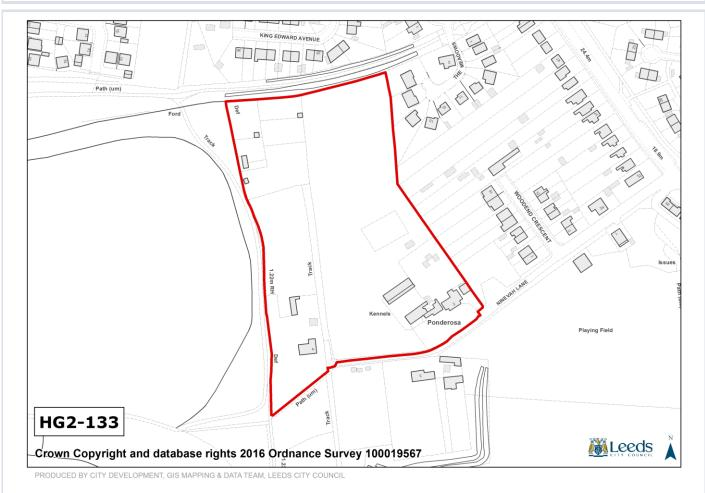
Site Capacity: 65 units

Site Area: 2.92 hectares

Ward: Kippax and Methley

HMCA: Outer South East





• Highway Access to Site:

Ninevah Lane will need widening within the site to provide a footway and 5.5m carriageay.

• Ecology:

An ecological assessment of the site is required. Provision of native hedgerow and scrub planting in the south western corner, and a biodiversity buffer (not private garden space) along the western boundary

Site Reference: HG2-134 (827)

Site Address: Carlton View, Allerton Bywater

Housing allocation

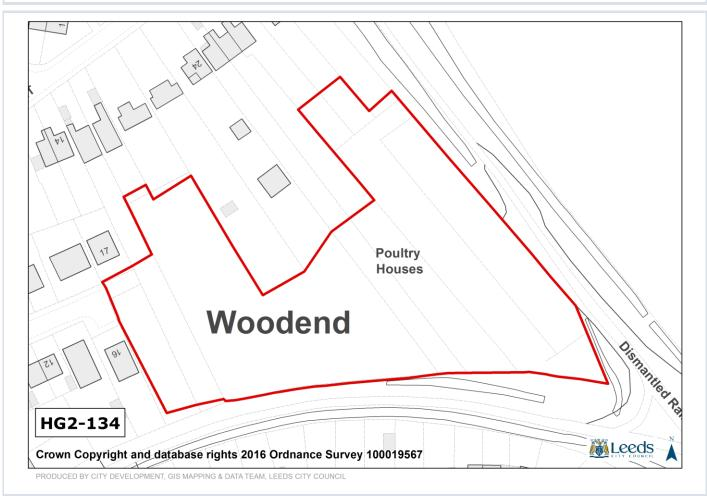
Site Capacity: 25 units

Site Area: 0.89 hectares

Ward: Kippax and Methley

HMCA: Outer South East





• Ecology:

An Ecological Assessment of the site is required and where appropriate, mitigation measures will need to be provided including a biodiversity buffer adjacent to the southern boundary (not for private garden space).

Site Reference: HG2-135 (310)

Site Address: Barnsdale Road, Allerton Bywater

Housing allocation

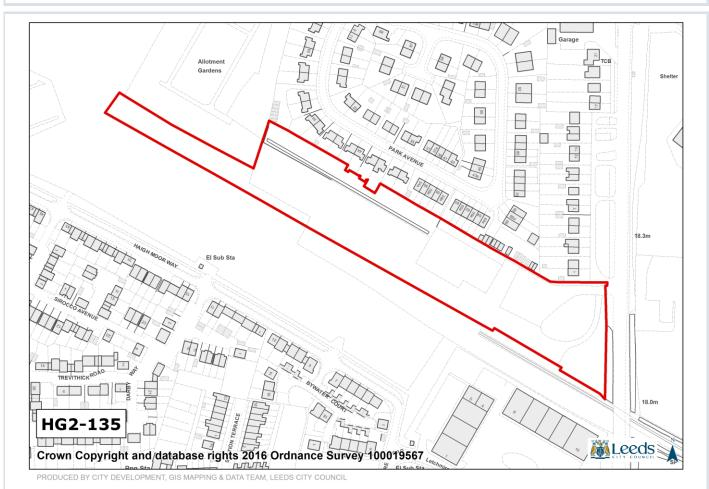
Site Capacity: 49 units

Site Area: 1.8 hectares

Ward: Kippax and Methley

HMCA: Outer South East





• Flood Risk:

A small part of the site is affected by flood risk. A sequential approach should be taken to the layout of the site so that no housing or other more vulnerable development is located in the zone 3 high flood risk part of the site.

• Ecology:

An Ecological Assessment of the site is required and where appropriate, mitigation measures will need to be provided including a biodiversity buffer adjacent to the southern boundary (not for private garden space) to strengthen the adjacent Leeds Habitat Network's east-west link.

Site Reference: HG2-235 (5268)

Site Address: Stocks Blocks site, Ninelands Lane, Garforth

Housing allocation

Site Capacity: 240 units

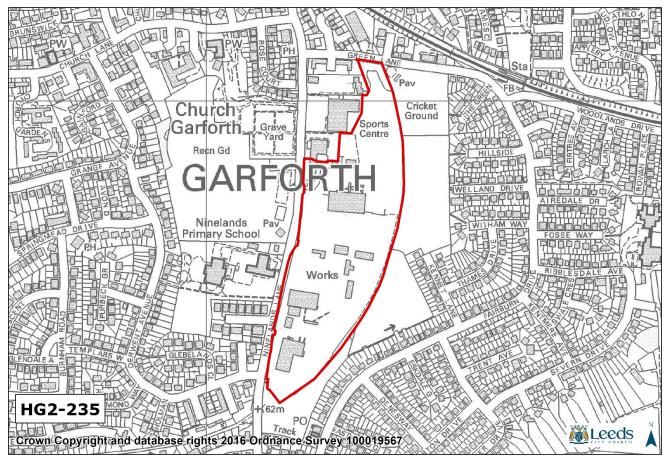
Site Area: 7.99 hectares

Ward: Garforth and Swillington

HMCA: Outer South East

Phase: 1





PRODUCED BY CITY DEVELOPMENT, GIS MAPPING & DATA TEAM, LEEDS CITY COUNCIL

• Highway Access to Site:

A footway is required along the site frontage to Ninelands Lane, traffic management measures will also be required.

• Local Highway Network:

This site will have a cumulative impact upon the A63 south of Garforth. The development will berequired to contribute to measures to mitigate the cumulative impact of this and other allocated sitesaffecting this length of the Selby Rd. This may include a contribution towards the proposed Garforth Southern Bypass.

• Ecology:

An ecological assessment of the site is required. Provide a biodiversity buffer adjacent to the eastern boundary (Leeds Habitat Network), not to be transferred to private ownership.

• Culverts and Canalised Water Courses:

The site contains a culvert or canalised watercourse. Development proposals should consider re-opening or restoration in accordance with saved UDP Policy N39B

Safeguarded Land

3.9.10 Section 2, paragraph 2.60 explains the need to designate sites as safeguarded land – a reserve of potential sites for longer term development post 2028.

POLICY HG3 – SAFEGUARDED LAND

THE SITE ALLOCATIONS PLAN DESIGNATES SITES TO BE SAFEGUARDED FROM DEVELOPMENT FOR THE PLAN PERIOD (TO 2028) TO PROVIDE A RESERVE OF POTENTIAL SITES FOR LONGER TERM DEVELOPMENT POST 2028 AND PROTECT THE GREEN BELT. THESE ARE SHOWN ON THE POLICIES MAP. IN OUTER SOUTH EAST THE SITES DESIGNATED AS SAFEGUARDED LAND ARE:

Plan Ref	Address	Area ha	Capacity		
HG3-18	Selby Road Garforth	18	500		
HG3-19	Moorgate Kippax	10.4			
HG3-20	Park Lane / Doctor's Lane (land off), Allerton Bywater	40.6	950		
	Safe	guarded land total:	1,616		

Sites for Older Persons Housing/Independent Living

3.9.11 Three housing allocations have easy access to Local Centres in Outer South East and have been identified as being particularly suitable for elderly or independent living schemes. These are shown on the HMCA area plans

POLICY HG4: THE SITE ALLOCATIONS PLAN IDENTIFIES SITES WHICH ARE PARTICULARLY SUITABLE FOR OLDER PERSONS HOUSING/ INDEPENDENT LIVING. THESE ARE SHOWN ON THE POLICIES MAP. IN OUTER SOUTH EAST THESE SITES ARE:

HG2-129 Ash Tree Primary School, Kippax HG2-130 Land at 25 - 29 High Street, Kippax HG2-132 Brigshaw Lane (land to east of), Kippax

Sites reserved for Future School Use

3.9.12 Section 2 paragraph 2.64 explains that where land is needed for provision of a school or schools, or extension to a school, these sites are identified on the plan at the end of the section. In Outer South East there is one site where part of the site is to be retained for a school. This site is:

HG2-124 Stourton Grange Farm South, Selby Road - Ridge Road, Garforth

Sites for Gypsies and Travellers

3.9.13 Section 2, paragraphs 2.66 to 2.73 explain the approach to allocating and safeguarding land for Gypsies and Travellers. No sites are proposed in Outer South East.

Sites for Travelling Showpeople

3.9.14 Paragraph 2.74 explains the approach to allocating sites for Travelling Showpeople. A new site for Travelling Showpeople is proposed At land off Pheonix Avenue, Micklefield under Policy HG8.

POLICY HG8: THE FOLLOWING SITES ARE ALLOCATED AS PERMANENT SITES FOR TRAVELLING SHOWPEOPLE. THESE ARE SHOWN ON THE POLICIES MAP AND FOR OUTER SOUTH EAST ARE AS FOLLOWS:

• HG8-3 – LAND OFF PHOENIX AVENUE, MICKLEFIELD

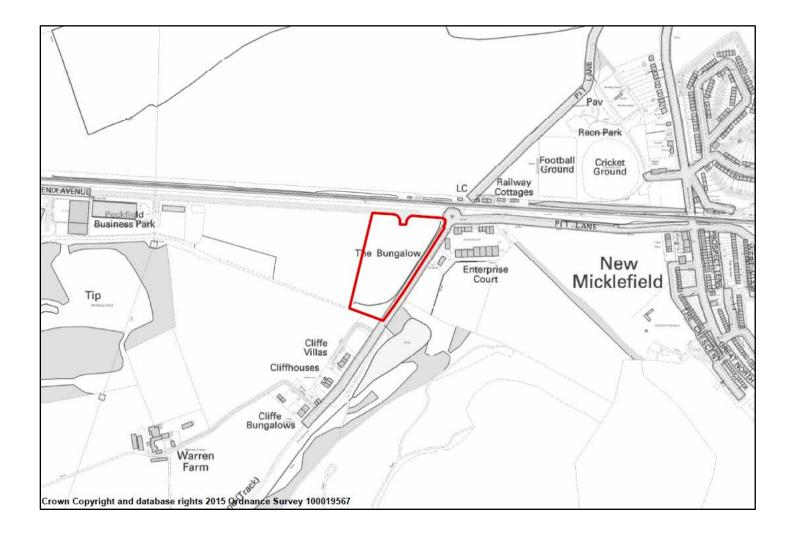
NEW TRAVELLING SHOWPEOPLE SITES GRANTED PERMANENT PLANNING PERMISSION AND IMPLEMENTED SHALL ALSO BE SAFEGUARDED FOR TRAVELLING SHOWPEOPLE.

PAGE LEFT INTENTIONALLY BLANK

HG8-3: LAND OFF PHOENIX AVENUE, MICKLEFIELD

Site Type: Travelling Showpeople Site Area: 1.99 ha Number of Plots: 6 Ward: Kippax & Methley HMCA: Outer South East





Site Requirements

<u>Highways</u>

Access to be taken from either Pit Lane or Phoenix Avenue.

<u>Trees</u>

Significant trees and areas of woodland should be protected and safeguarded. A tree survey should accompany any subsequent planning application.

Ecology

An ecological assessment of the site is required and where appropriate, mitigation measures will need to be provided to protect and enhance the ecological interest of the site and surrounding area.

Contaminated Land:

A contaminated land assessment should accompany any subsequent planning application.

<u>Other</u>

The site shall only be occupied by those persons who meet the legal definition of Travelling Showpeople.

EMPLOYMENT PROPOSALS FOR OUTER SOUTH EAST

Offices

3.9.15 The sites in Outer South East have been assessed to determine their total contribution towards an overall district requirement of **1,000,000 sq m** office based development. Sites which either have planning permission for office use (as at 1.4.16) and/or were allocated for employment including office in the Unitary Development Plan and are to be retained as such count towards the employment requirement.

POLICY EO1 – IDENTIFED SITES FOR OFFICE USE

THE SITE ALLOCATIONS PLAN IDENTIFIES SITES WHICH:

1)HAVE EXISTING OR RECENTLY EXPIRED PLANNING PERMISSION, OR WERE PREVIOUSLY ALLOCATED FOR USES INCLUDING OFFICE IN THE UNITARY DEVELOPMENT PLAN, AS IDENTIFIED OFFICE SITES.

2) IDENTIFIED OFFICE SITES CONTRIBUTE TO THE TARGET FOR OFFICE USE SET OUT IN CORE STRATEGY POLICY SP9.

THESE ARE SHOWN ON THE POLICIES MAP (FOR MIXED USE OR OFFICE USE). IN OUTER SOUTH EAST THESE SITES ARE:

Plan Ref	Saved UDP Ref			Capacity sqm
EO1-17	E 4.40	Ph1a Offices Hawks Park North Newhold Aberford Road Garforth	3.8	1,860
MX1-27	E4:12	Station Road Allerton Bywater	21.2	6,950
Identified office employment total:				

3.9.16 There are no proposed allocations for office development in Outer South East.

General Employment

3.9.17 The sites in Outer South East have been assessed to determine their total contribution towards an overall district requirement of 493 hectares of industrial and warehousing land. Sites which either have planning permission for general employment uses as at 1.4.16 and/or are allocated for general employment in the Unitary Development Plan and are to be retained as such count towards the employment requirement. These are Identified General Employment Sites.

POLICY EG1- IDENTIFED SITES FOR GENERAL EMPLOYMENT USE

1) THE SITE ALLOCATIONS PLAN IDENTIFIES SITES WHICH HAVE EXISTING OR RECENTLY EXPIRED PLANNING PERMISSION, OR WERE PREVIOUSLY ALLOCATED FOR USES INCLUDING GENERAL EMPLOYMENT IN THE UNITARY DEVELOPMENT PLAN AS IDENTIFIED GENERAL EMPLOYMENT SITES.

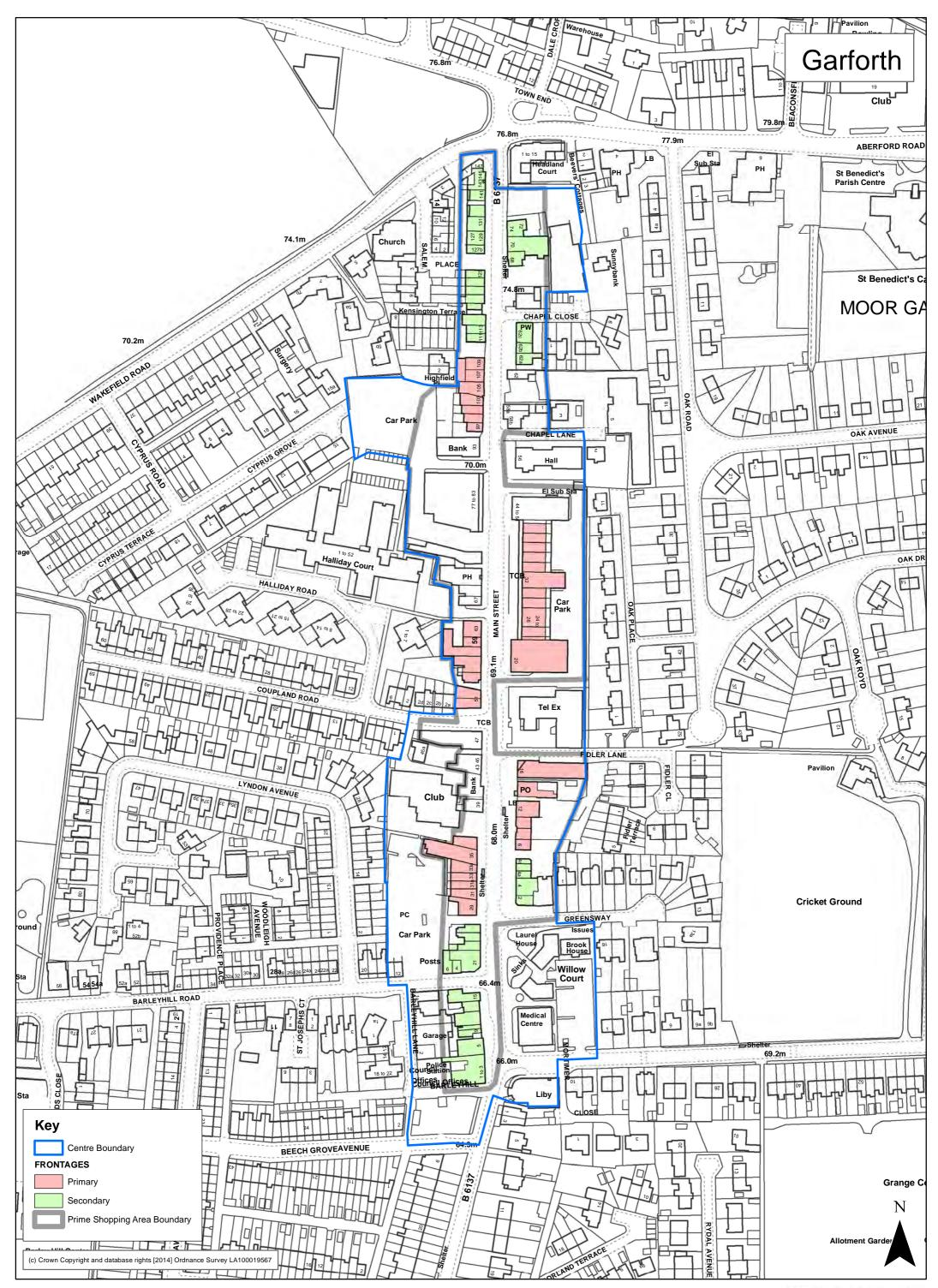
2) IDENTIFIED GENERAL EMPLOYMENT SITES CONTRIBUTE TO THE TARGET FOR GENERAL EMPLOYMENT USE SET OUT IN CORE STRATEGY POLICY SP9. THESE ARE SHOWN ON THE POLICIES MAP (FOR MIXED USE OR GENERAL EMPLOYMENT USE). IN OUTER SOUTH EAST THESE SITES ARE:

Plan Ref	Saved UDP Ref	Address	Area ha	Capacity (ha)
EG1-35	n/a	Ph2 Hawks Park North Newhold Aberford Road Garforth	16.6	12.99
EG1-36	E4:13	Ph1 Warehouse Hawks Park North Newhold Aberford Road Garforth	7.2	4.08
EG1-37	E3B:4	Proctors Site New Hold Garforth	1.1	1.11
EG1-38	E3B:4	Ash Lane Procter Bros Site	0.44	0.44
EG1-39	E3B:4	Existing Works At Proctors Site New Hold Garforth	0.2	0.2
EG1-40	E3B:4	New Hold Est Garforth Plot 17	0.32	0.32
EG1-41	E3B:4	New Hold Est Garforth Plot 9	0.2	0.15
EG1-42	E3B:4	New Hold Est Garforth Plot 3-5	0.6	0.58
EG1-43	E3B:6	Unit3 Peckfield Business Park Micklefield	1.54	1.54
EG1-44	E3B:6	Peckfield Business Park Micklefield	5.01	5.01
EG1-45	n/a	6A & 7 Astley Way Swillington	0.7	0.68
Identified general employment total:				

3.9.18 There are no proposed allocations for general employment in Outer South East (Policy EG2).

GREEN SPACE PROPOSALS FOR OUTER SOUTH EAST

- 3.9.19 The Plan shows the green space sites proposed for designation within the Outer South East HMCA. These are predominantly existing UDP green space sites (some updated and modified to reflect the current situation) and additional sites identified through the Open Space, Sport and Recreation Assessment (OSSRA July 2011) . Existing green space located within housing or employment allocations is not identified for designation however green space provision within any housing proposal will be addressed through the planning application process and the application of Policy G4 (New Green Space Provision) of the Core Strategy. The provision of green space is also a site requirement in some cases in the housing section. Any UDP green space sites that are not shown are proposed for deletion mainly because they are no longer in an open space use or are below the 0.2ha threshold.
- 3.9.20 The new St Aidan's Country Park (334.3ha) has been created on the old St Aiden's open cast site, managed by the RSPB. It is a haven for birds and animals and provides a variety of informal recreational opportunities. The RSPB also manages Fairburn Ings Nature Reserve (near Allerton Bywater)(102ha) which contains lakes, wet grassland and woodland habitats and allows visitors to bird watch and discover about the range of habitats. There are a number of smaller wooded areas such as Castlehill Woods (23.1ha) and Hollinhurst Wood (13.2ha) as well as Town Close Hills (25.2ha) in Kippax which is partly woodland. There are a number of smaller green spaces, many within the villages and towns within the area. These allow residents to access a variety of green spaces for recreation. Nevertheless, provision is still in need of improvement in terms of quantity, quality and accessibility. Surpluses and deficiencies by typology for the wards that fall completely or partially within the Outer South East HMCA are contained in the Green Space Background Paper.

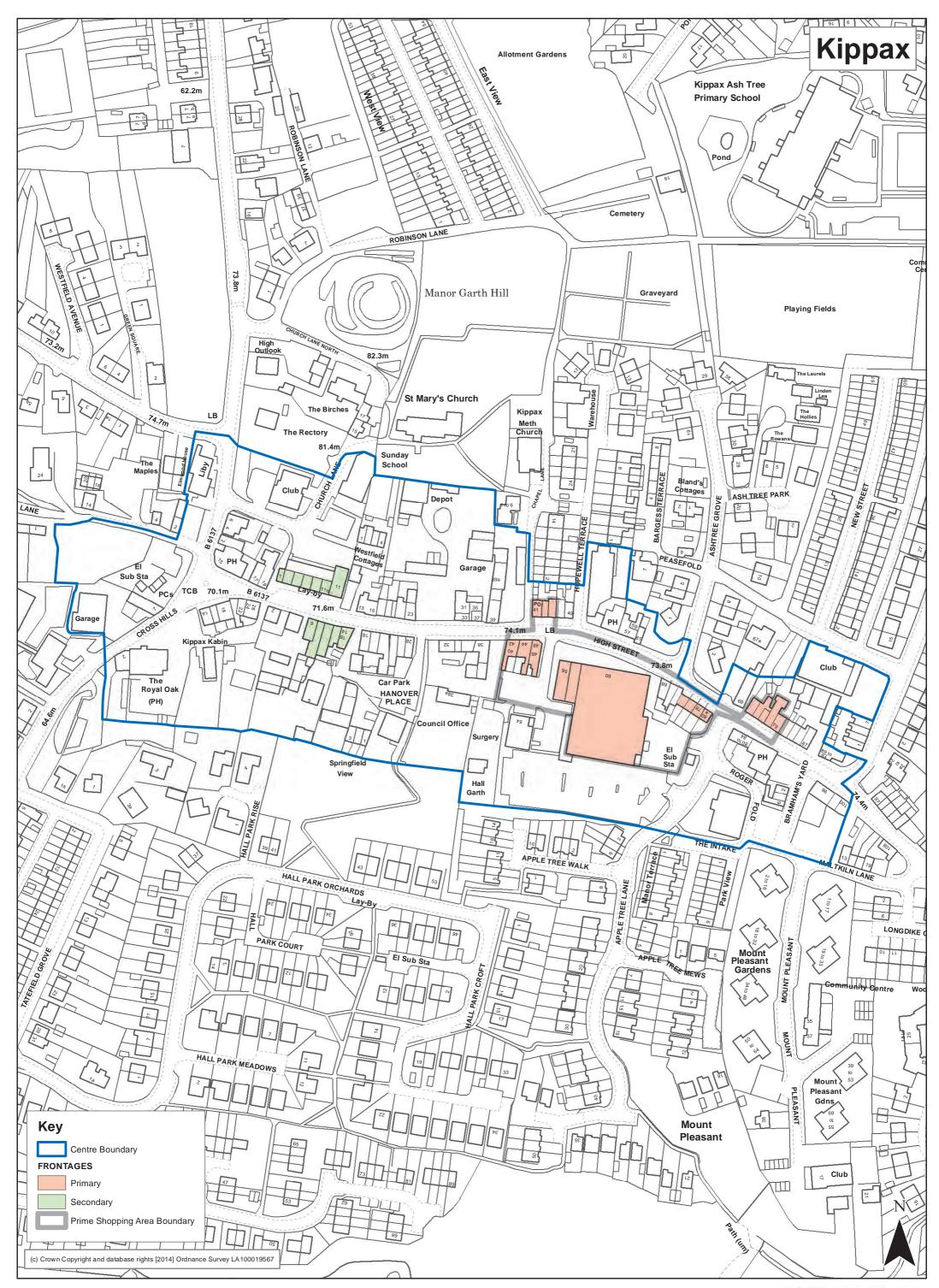


PRODUCED BY GIS MAPPING & DATA TEAM, CITY DEVELOPMENT, LEEDS CITY COUNCIL

Path: L:\CGM\GIS Projects\Site Allocations DPD Phase 2\Retail\Master.mxd



THIS MAP (OR AN EXTRACT) IS AVAILABLE AT A LARGER SIZE

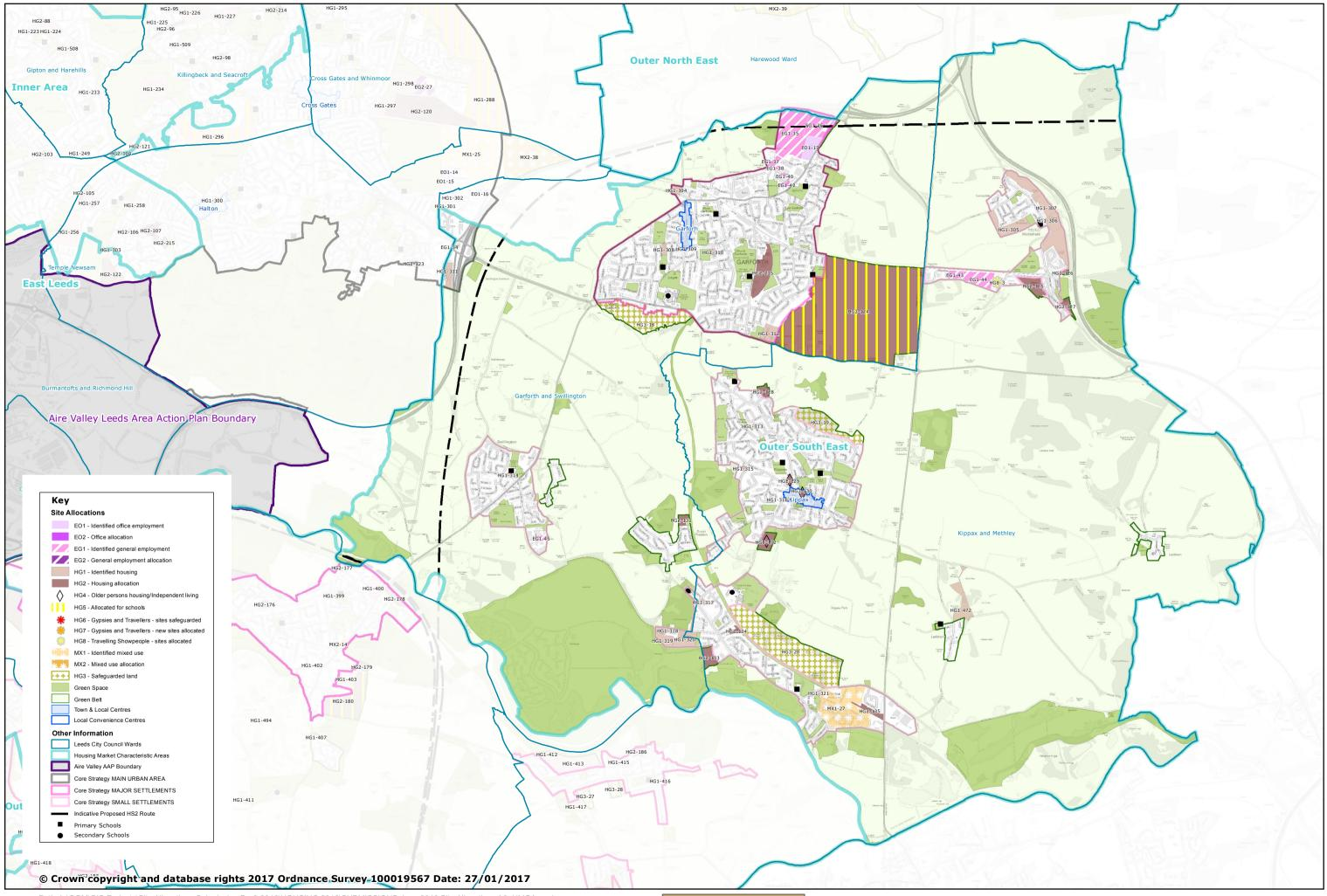


PRODUCED BY GIS MAPPING & DATA TEAM, CITY DEVELOPMENT, LEEDS CITY COUNCIL

Path: L:\CGM\GIS Projects\Site Allocations DPD Phase 2\Retail\Master.mxd



THIS MAP (OR AN EXTRACT) IS AVAILABLE AT A LARGER SIZE



Path: L:\CGM\GIS Projects\Site Allocations Submission Draft 2016\HOUSING 2016\SUBMISSIONS June 2016 Site Allocations A3_HMCA.mxd PDF's: L:\CGM\GIS Projects\Site Allocations Submission Draft 2016\HOUSING 2016\SUBMISSIONS January 2017 Site Allocations A3_HMCA

HMCA AREA Outer South East

