

Site Allocations Plan and Aire Valley Leeds Area Action Plan

Nature Conservation Background Paper

Publication Draft

Leeds Local Development Framework Development Plan Document September 2015

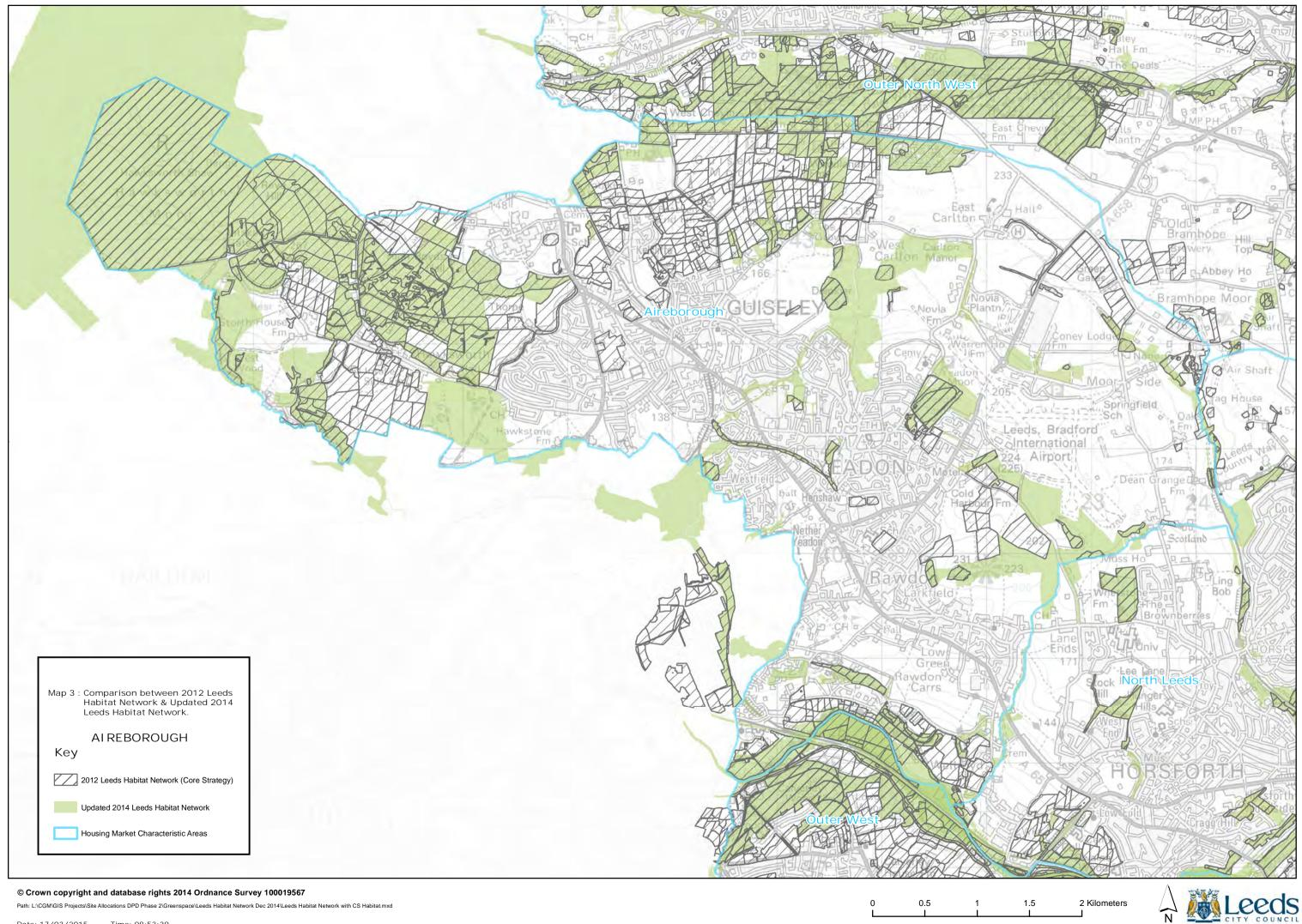


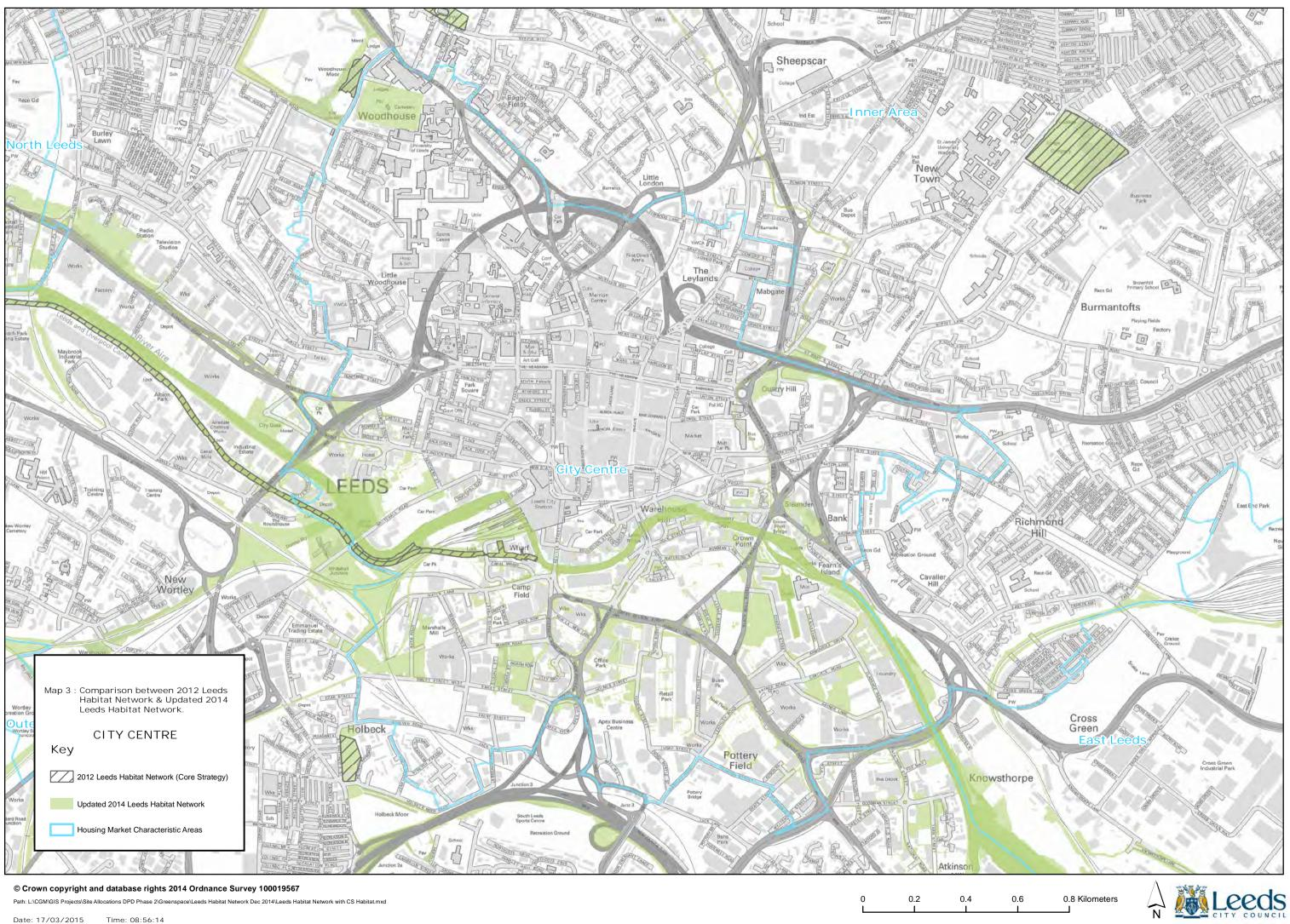
www.leeds.gov.uk/yourcity

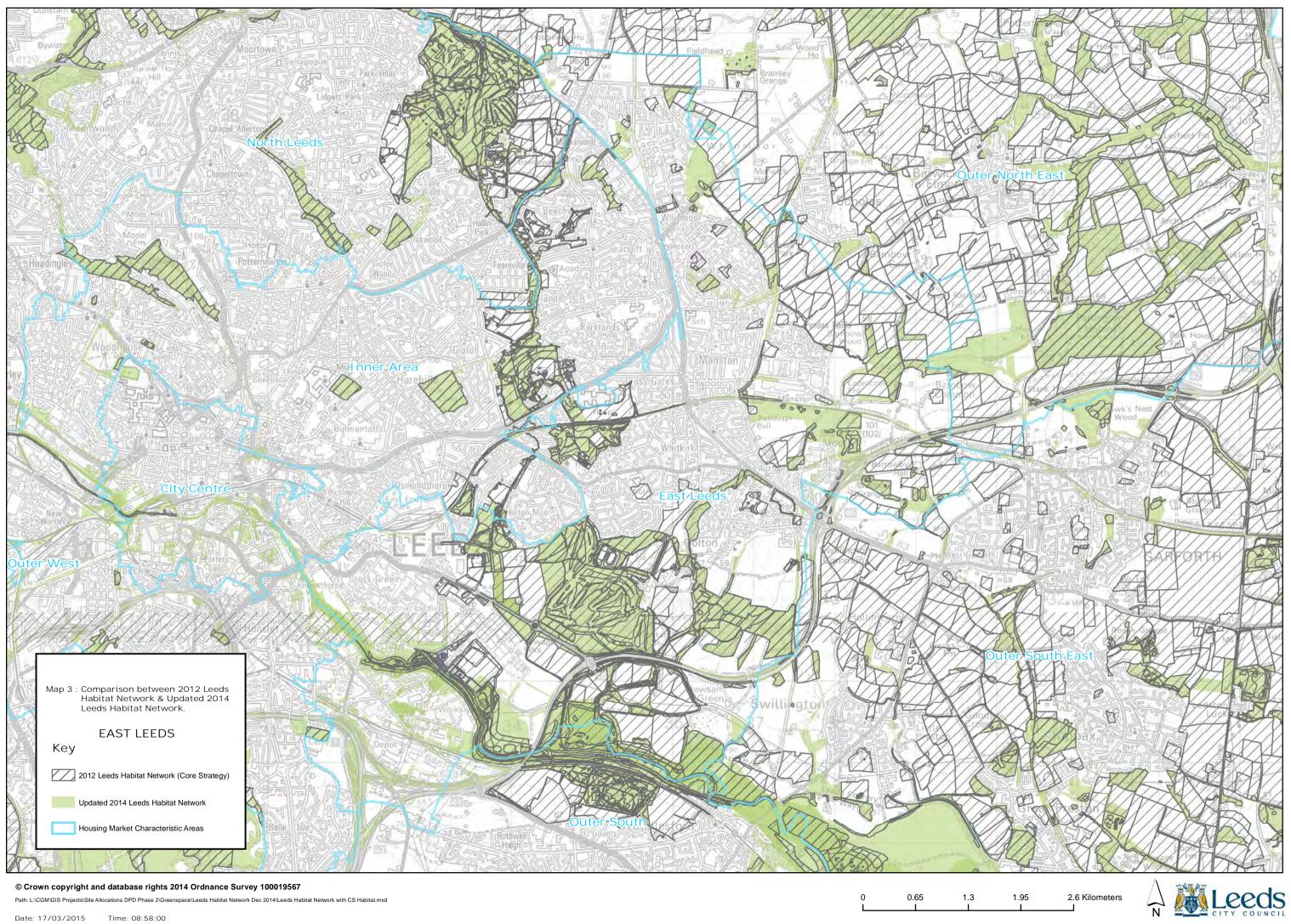
Contents:	Page
1.0 Schedule of Designated Nature Conservation Sites	
1.1 Introduction	3
1.2 Policy Background	3
1.3 Designated International and National Sites	4
1.4 Designated Local Sites	4
1.4.1 New Terminology for Designated Local Sites	5
1.4.2 Role of the West Yorkshire Local Sites Partnership	5
1.4.3 Status of Local Sites identified in the 2006 UDP	6
1.4.3.1 Current Status of SEGI and LNRs identified in the 2006 UDP	6
1.4.3.2 Current Status of Leeds Nature Areas identified in the 2006 UDP	6
1.4.4 New Local Wildlife Sites & Local Geological Sites designated since the 2006 UDP	7
1.5 Hierarchy of Designated Sites from UDP to LDF	8
1.6 Additional note on Policy G8	8
2.0 Leeds Habitat Network	
2.1 Introduction	9
2.2 Background	9
2.3 The role of the Leeds Habitat Network	10
2.4 How the Leeds Habitat Network has been identified	11
2.5 How to view the Leeds Habitat Network	12
Appendices	
Appendix 1 - Schedule of Nature Conservation Designations from UDP 2006 Volume 2 Appendix 8	14
Appendix 2 - Local Wildlife Sites & Local Geology Sites since UDP 2006	18
Appendix 3 – Maps Showing Nature Conservation Designations:	
Appendix 3i - Map 1 Nature Conservation Designations & Leeds Habitat Network	20
Appendix 3ii - Map 2 Updated 2014 Leeds Habitat Network with broad habitat categories	21
Appendix 3iii - Map 3 Comparison between 2012 Leeds Habitat Network and Updated 2014 Leeds Habitat Network	22

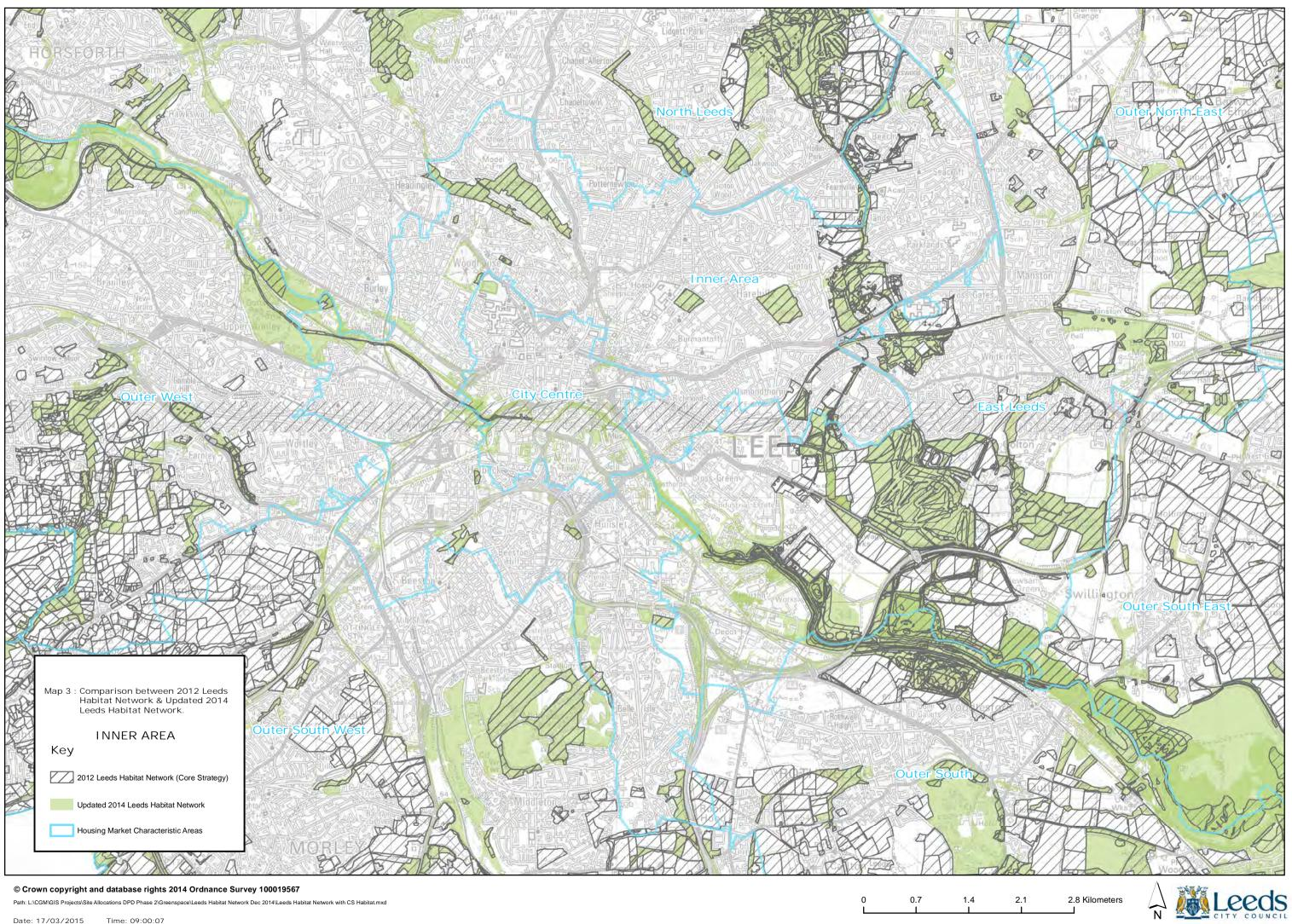
Appendix 3iii Maps Showing Nature Conservation Designations for the 11 Housing Market Characteristic Areas

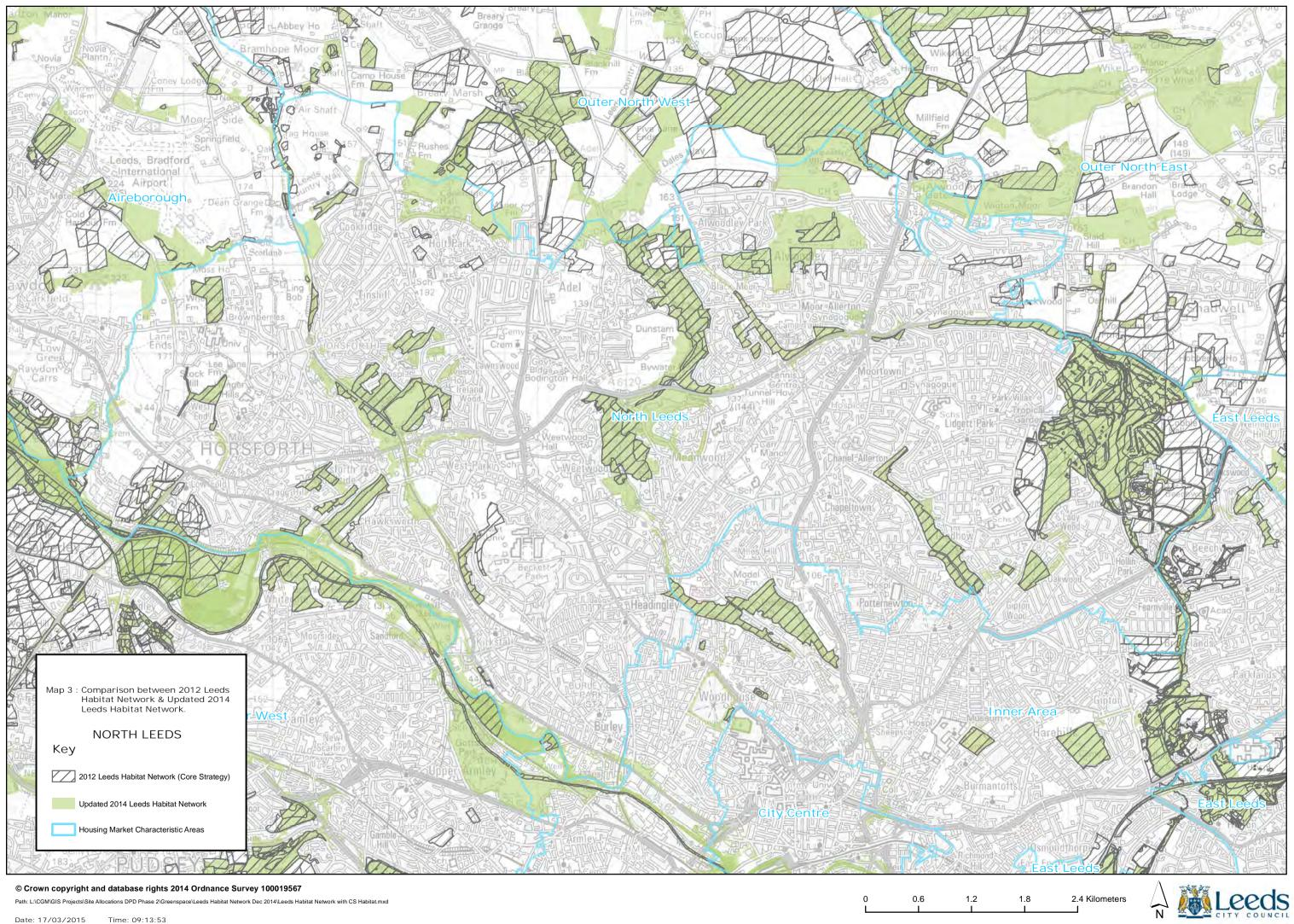
Map 3 Comparison between 2012 Leeds Habitat Network and Updated 2014 Leeds Habitat Network



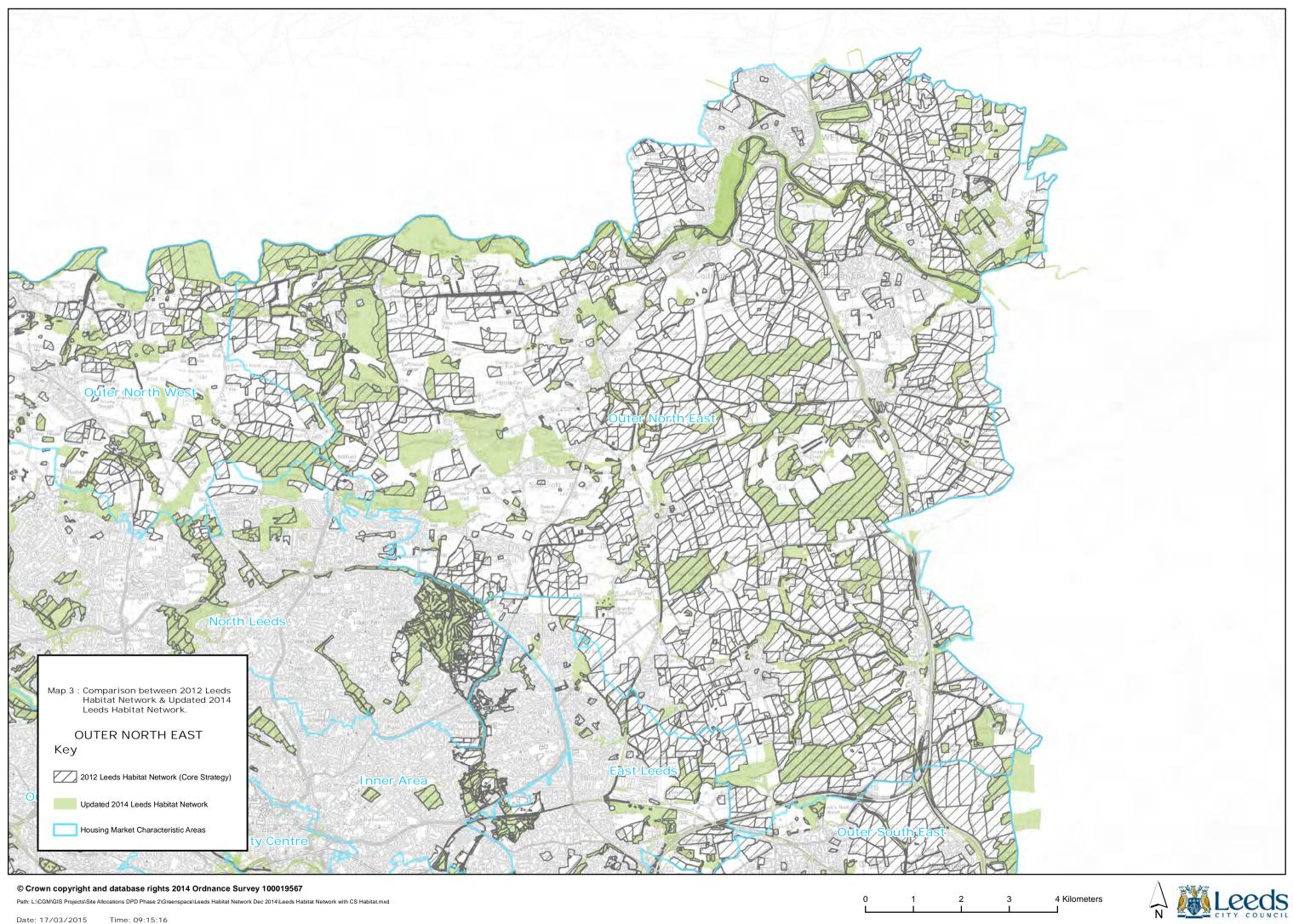


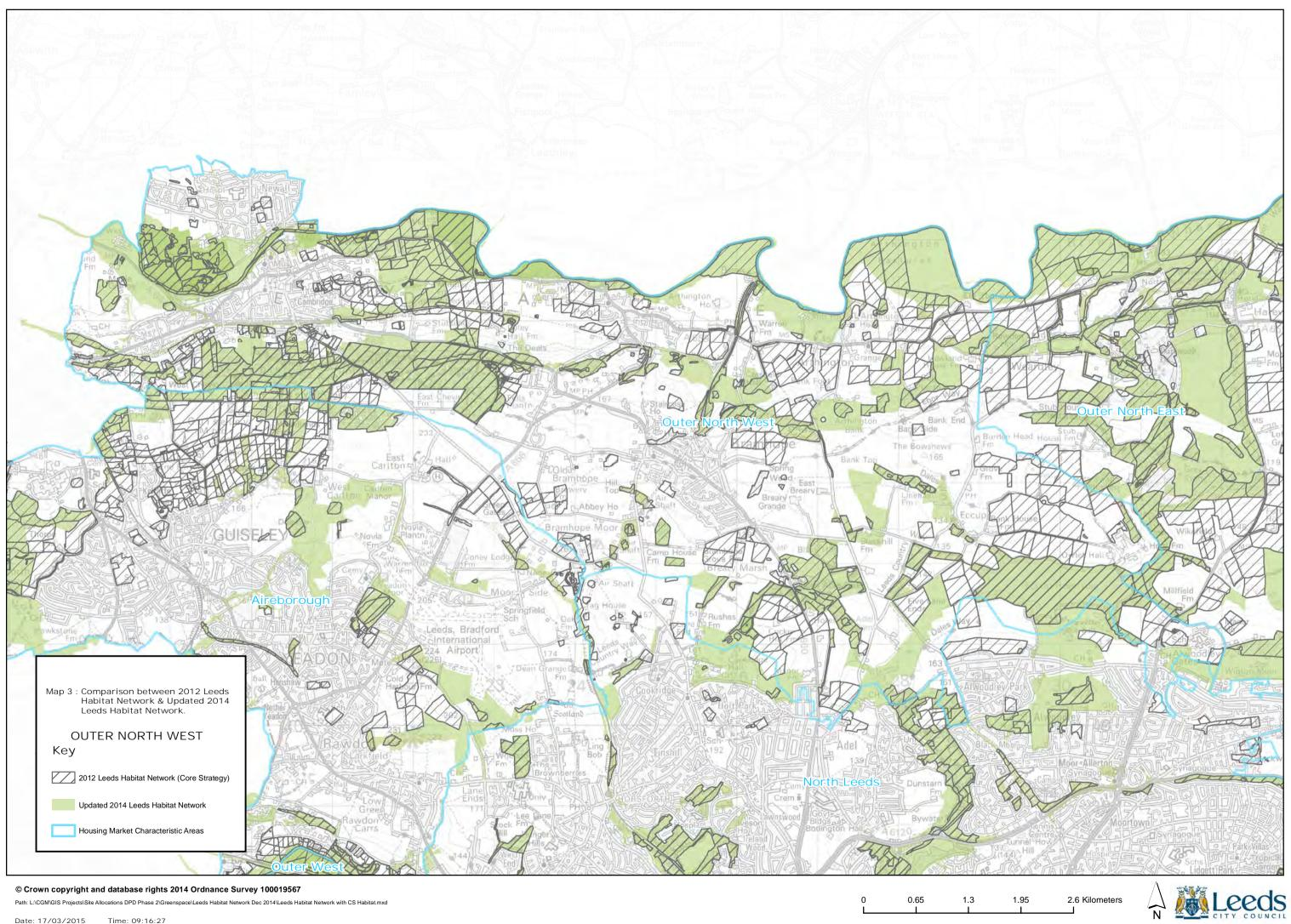






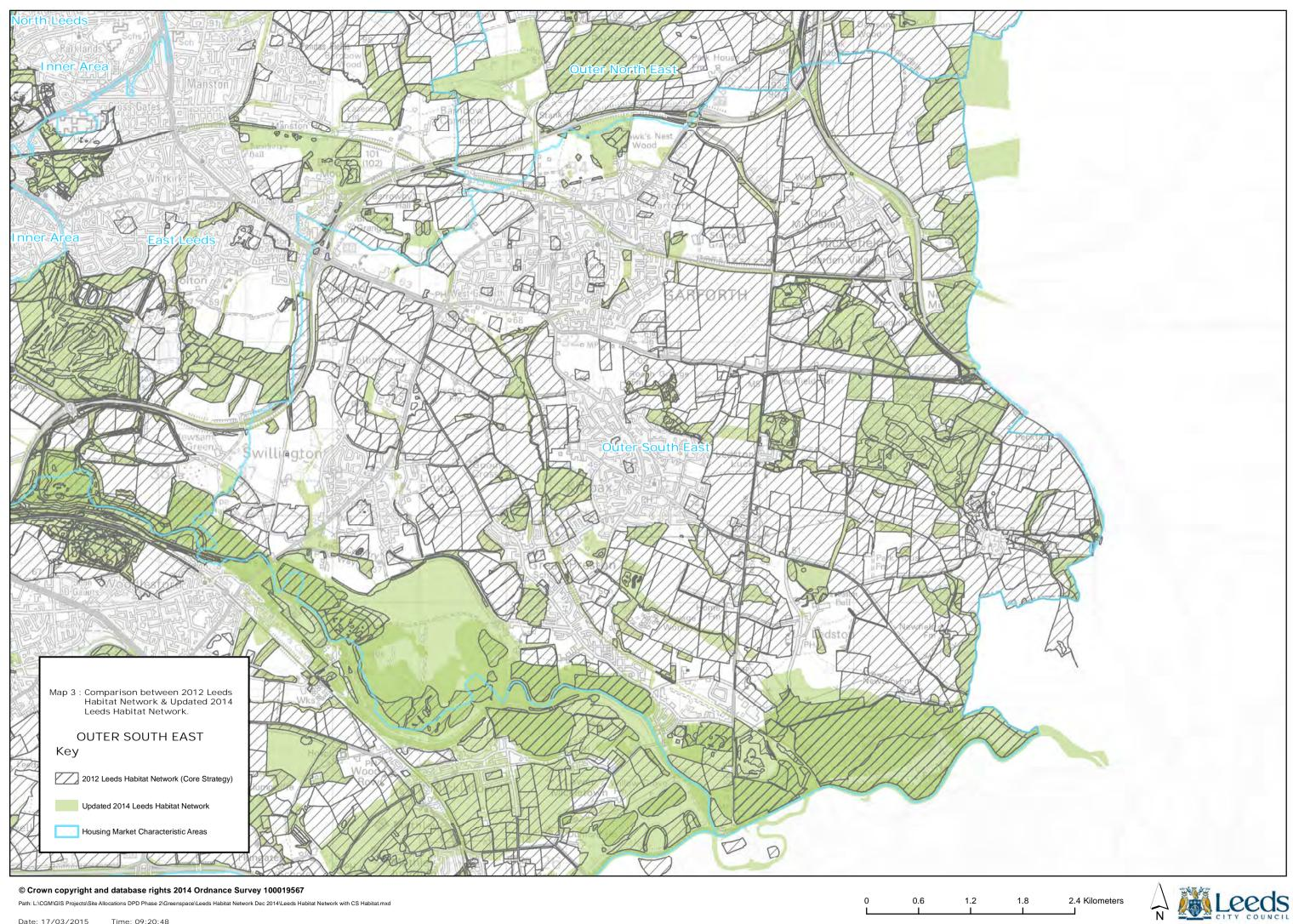
Path: L:\CGM\GIS Projects\Site Allocations DPD Phase 2\Greenspace\Leeds Habitat Network Dec 2014\Leeds Habitat Network with CS Habitat.mxd

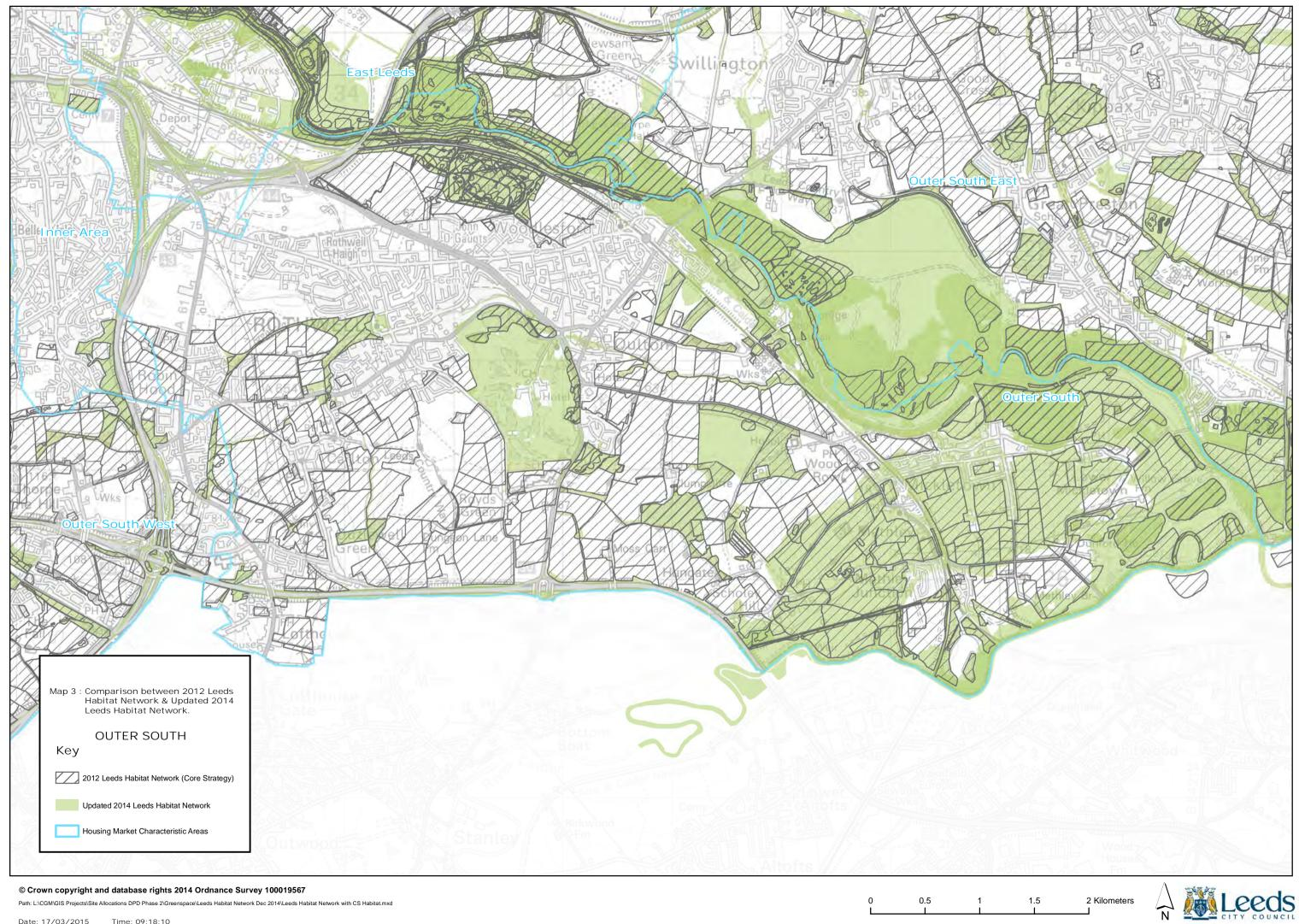


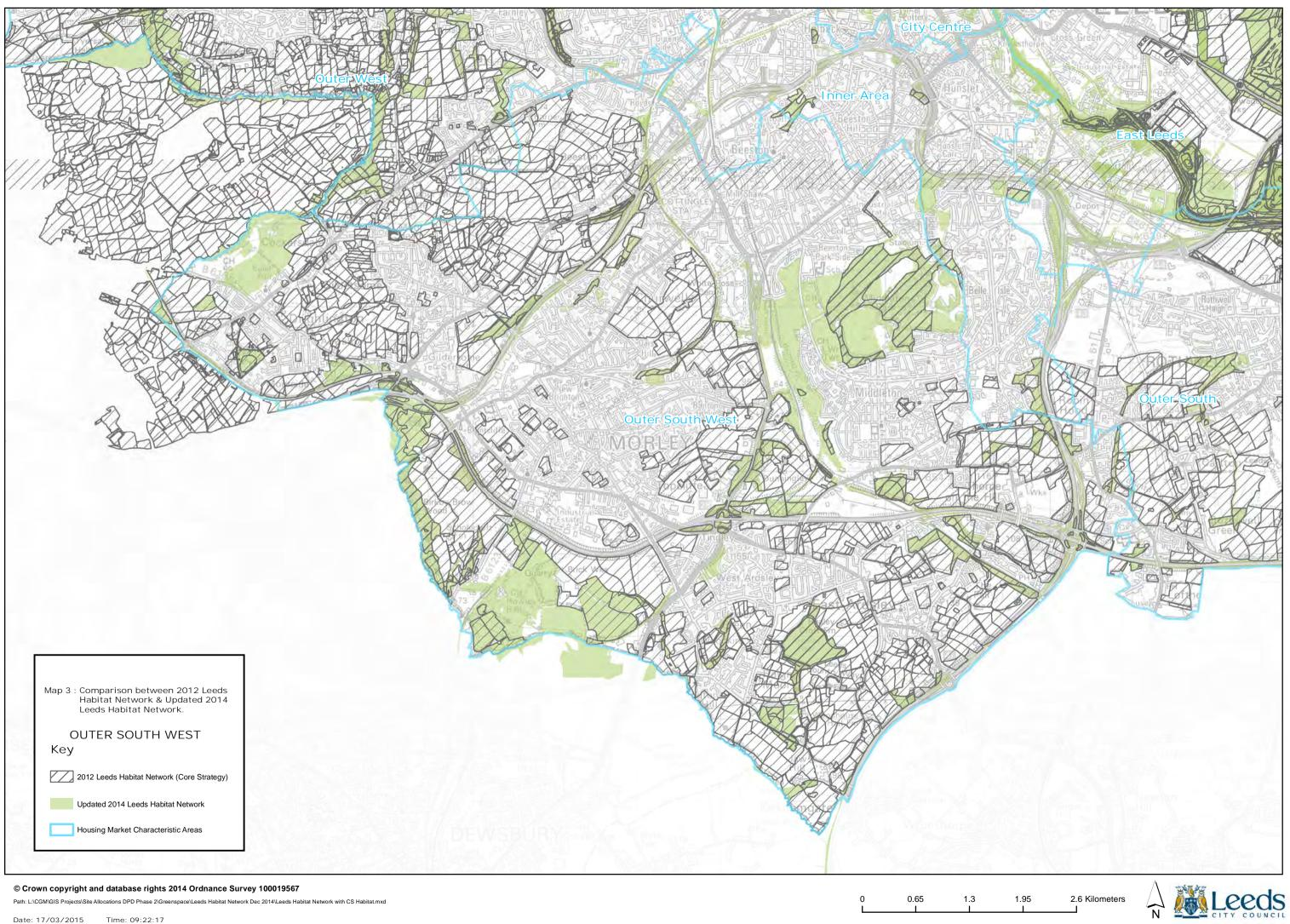


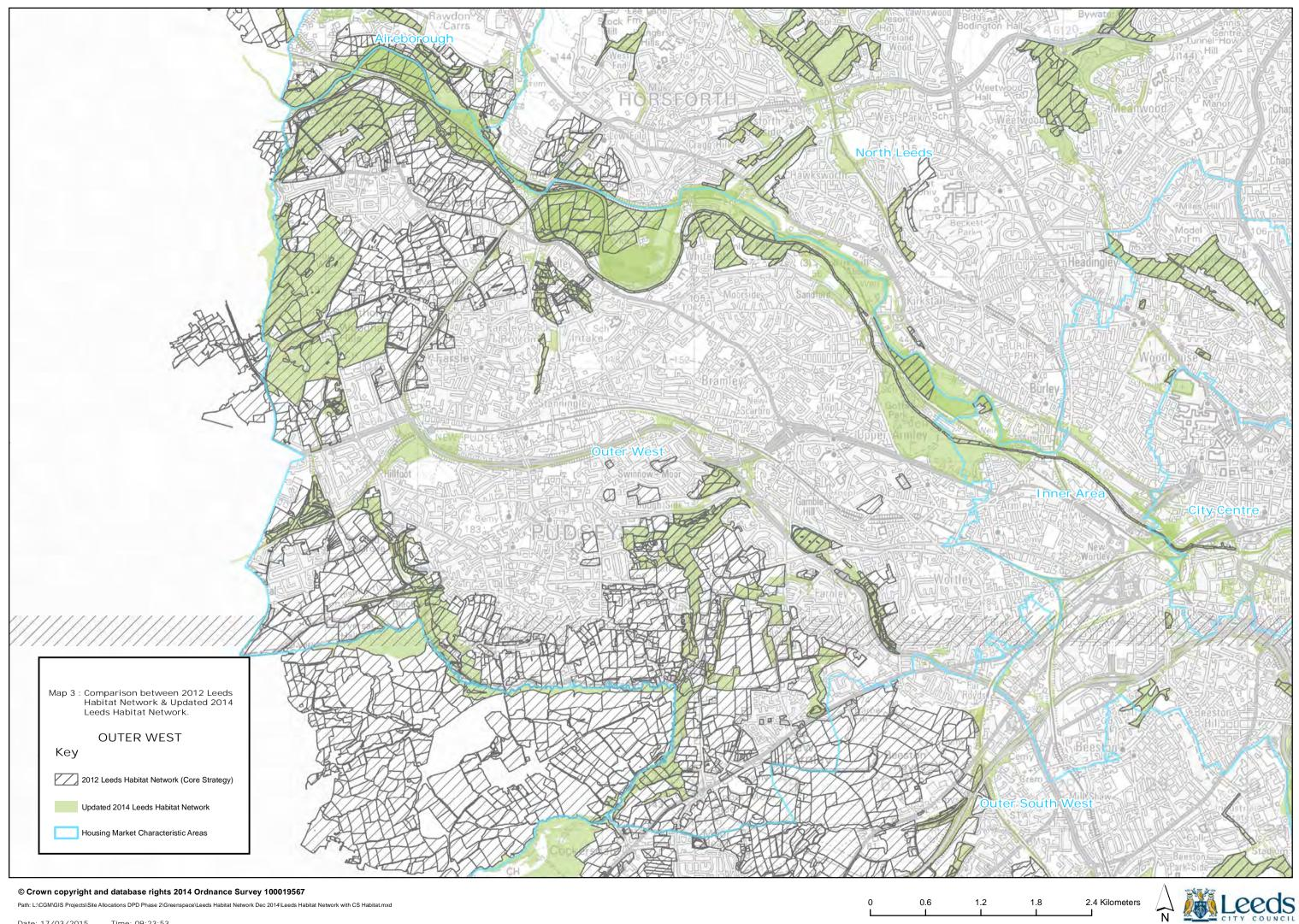
N

Path: L:\CGM\GIS Projects\Site Allocations DPD Phase 2\Greenspace\Leeds Habitat Network Dec 2014\Leeds Habitat Network with CS Habitat.mxd









For more information, please contact:

LDF Publication Draft Consultation Forward Planning & Implementation The Leonardo Building 2 Rossington Street Leeds LS2 8HD

Email:

Site Allocations: sap@leeds.gov.uk Aire Valley Leeds AAP: avlaap@leeds.gov.uk Web: www.leeds.gov.uk/yourcity



Site Allocations Plan and Aire Valley Leeds Area Action Plan

Environmental Designations Background Paper Publication Draft Leeds Local Development Framework Development Plan Document September 2015